
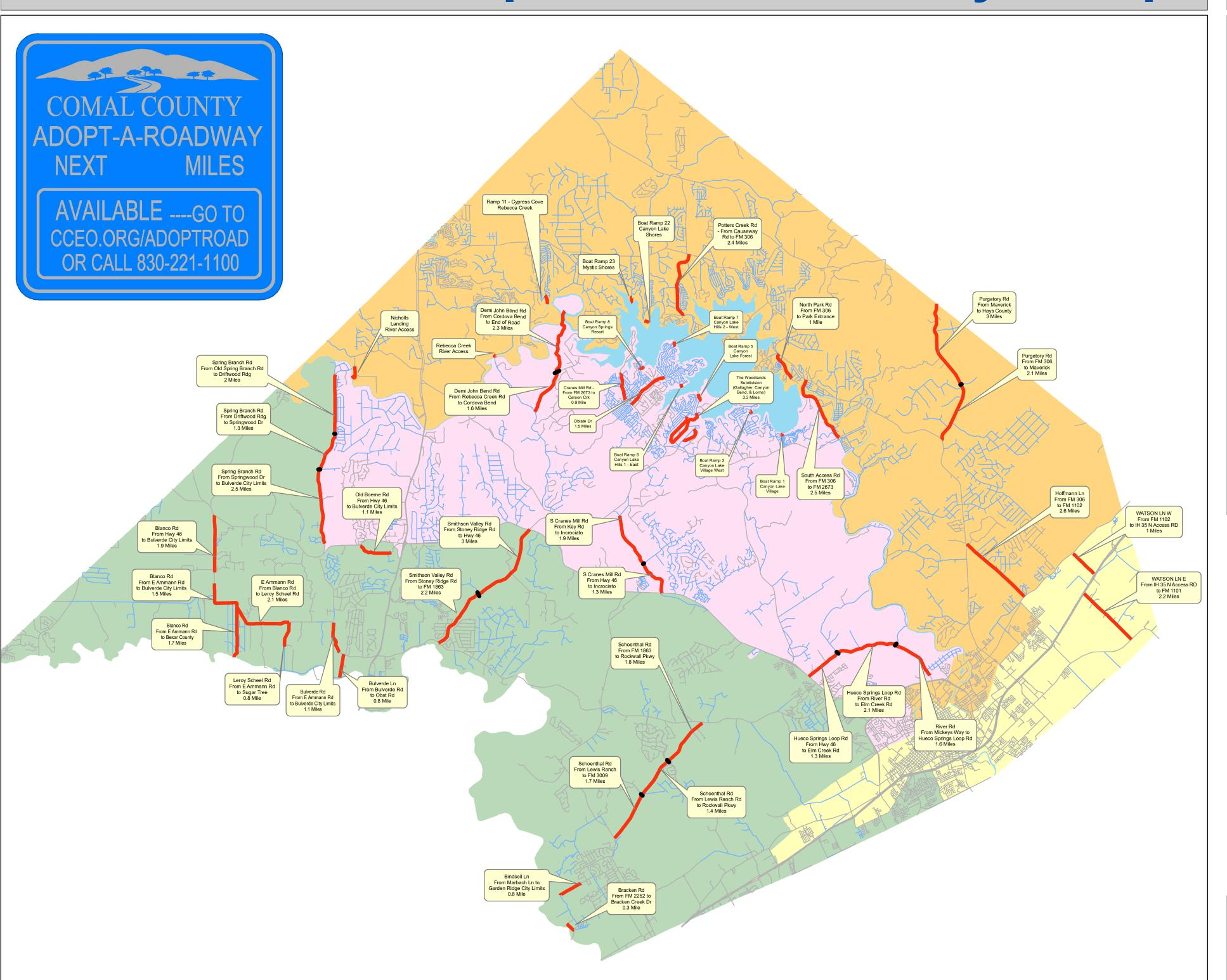
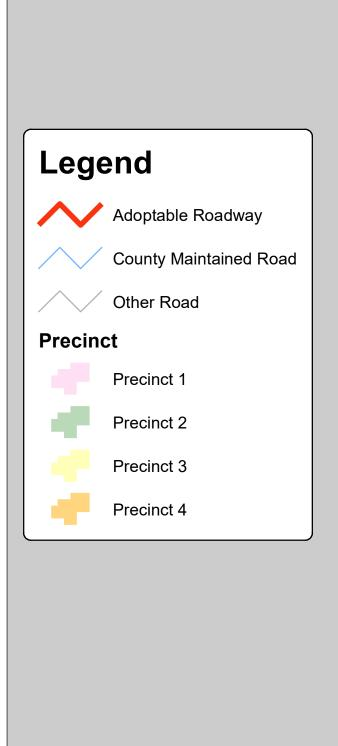
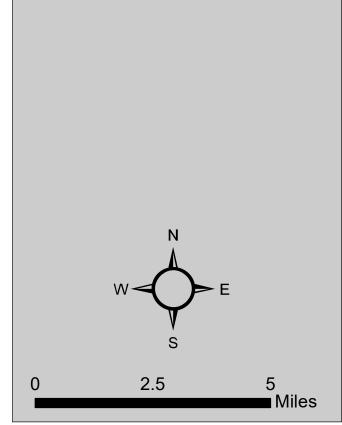
## Official Adopt-A-Roadway Map









For information concerning the source of the data, please contact:

Comal County Engineer's Office
195 David Jonas Dr

New Braunfels, TX 78132
(830)608-2090

This product is for informational purposes and may not have been prepared for or be suitable for legal, engineering, or surveying purposes. It does not represent an on-the-ground survey and represents only the approximate relative location of property boundaries.